

Bremen | Niedersachsen | Sachsen-Anhalt

# Water quality as a challenge for achieving SDG 6

21. Februar 2019 Frankfurt am Main

Godehard Hennies Geschäftsführer CEO Wasserverbandstag e.V.



### Wasserverbandstag

## Approx. 950 Associations with various Terms of Reference

- Coastal protection (600 km of dikes along the North Sea) and flood protection for inland rivers
- Waters maintenance for regional rivers (28.000 km) and local rivers (130.000 km)
- Drinking water (80 % market share in the rural areas)
- Wastewater treatment and disposal
- Further tasks according to § 2 legal regulation for water Boards

### Members of the Associations

- Municipalities
- Landowners
- Self-governing bodies governed by public law



Niedersächsischer Landesbetrieb für Wasserwirtschaft, Küsten- und Naturschutz



### **Deichgeschütztes Gebiet in Niedersachsen** Dike Protected Area in Lower-Saxony



(1) Leda-Sperrwerk (2) Emssperrwerk (3) Sperrwerk Leysiel (4) Hunte-Sperrwerk (5) Ochtum-Sperrwerk (6) Lesum-Sperrwerk (7) Geeste Sturmflutsperrwerk (8) Ostesperrwerk (9) Sperrwerk Freiburg (10) Sperrwerk Wischhafen (11) Sperrwerk Ruthenstrom (12) Sperrwerk Abbenfleth (13) Schwinge-Sperrwerk (14) Lühe-Sperrwerk (15) Este-Sperrwerk (16) Sperrwerk Seevesiel (17) Ilmenau-Sperrwerk

- 645 km Hauptdeiche, 17 Sperrwerke, 88 km Schutzdünen.
- 6.600 km<sup>2</sup> deichgeschütztes Gebiet, 1,2 Mio Einwohner
- Hohes Schutzniveau, kein absoluter Schutz

Frank Thorenz NLWKN Norden-Norden

Deichkonferenz Gandersum 23.03.2009



## Water Boards in Lower Saxony

- Public Entities, involving stakeholders cooperatively
- Self-governing under various administrative supervision
- In Common Public Interest and non-profit
- Membership area-wide: municipalities and/or landowners
- Insolvency free obligation
- Allocation of tasks mainly in rural areas

#### **SUSTAINABLE DEVELOPMENT GOAL 6** Ensure availability and sustainable management of water and sanitation for all



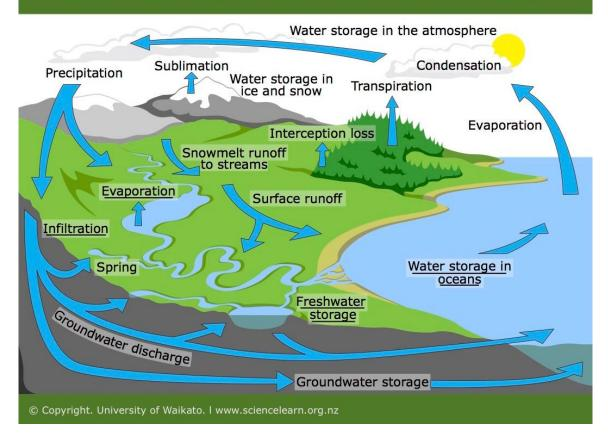
Wasserverbandstag e.V. Bremen I Niedersachsen I Sachsen-Anhalt





Bremen | Niedersachsen | Sachsen-Anhalt

#### **DYNAMIC AND COMPLEX: THE GLOBAL WATER CYCLE**



6

## Managing basics



- Data collection and development of suitable models describing the local and regional water cycle (decision support and)
- Implementation of state of the art (Industrial Standard DIN, EU directives, federal and regional law, regional planning programs)



Bremen | Niedersachsen | Sachsen-Anhalt

#### GRo CAM-Tool (Coastal Aquifer Management) WATER AS A GLOBAL RESOURCE CAM Dialog Platform & Decision Support Stakeholder Dialog Platform Dialog Platform Dialog Platform Water Water Water Informed by data and models on water quality and Goveraccounting auditing nance quantity (scenario projections) As well as auditing analyses and governance settings Each project is accessible for multiple users Allows each user to define preferences (indicators) MCDA Processing for finding compromise Stakeholder gain transparency and objectivity in the decision making process

February 20, 2019 | Dr. Konstantin Scheihing and Malte Eley | GRoW Mid-term Conference, Frankfurt am Main | go-CAM | 10



## EU Framework with subsidiarity consequences



Wasserverbandstag e.V. Bremen I Niedersachsen I Sachsen-Anhalt

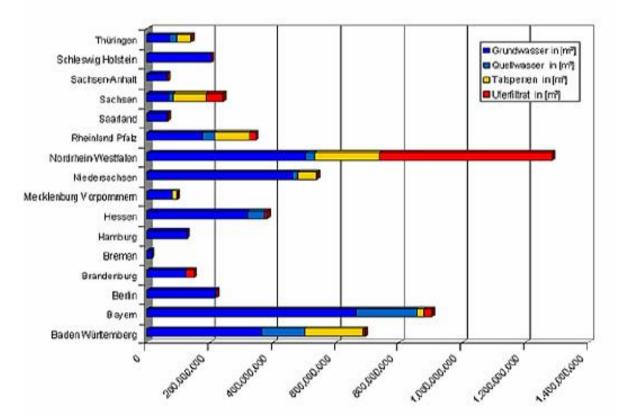
- The EU Water Framework Directive considers as its number one: "Water is not a commercial product like any other but a heritage which must be protected, defended and treated as such."
- This includes in our area water quantity aspects as well: Freshwater and drinking water supply is based on groundwater abstraction and thus groundwater is part of the common goods.

9

## Basics and framework conditions



Bremen | Niedersachsen | Sachsen-Anhalt



## 85 % of the drinking water in Lower Saxony is extracted from groundwater!







#### Profile of the German Water Sector

2015

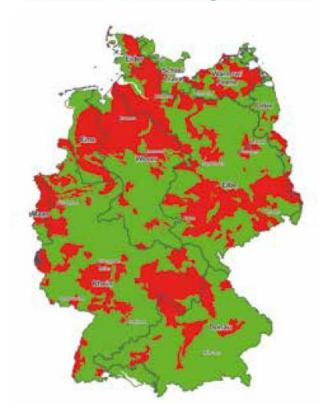


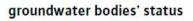


Wasserverbandstag e.V. Bremen I Niedersachsen I Sachsen-Anhalt



#### Chemical status of groundwater bodies in Germany







unclear

- capital of German Land
- German capital
- river basin unit

Source: Federal Ministry for the Environment, Nature Conservation, Building and Nuclear Safety/Federal Environmental Agency – "Water Framework Directive – The way towards healthy waters". Based on the data of the portal WasserBLICK/BfG, status 03/2010



#### Water - it's not like you need to live: you are life itself.

You are the most delicious possession of the earth.

Antoine de Saint-Exupéry